²²²Rn and ²²⁰Rn concentrations in selected soils developed on the igneous rocks of the Kaczawa Mountains (Sudetes, Poland)

Maria Dziurowicz¹, Dariusz Malczewski¹ and Jerzy Żaba¹

This study presents the preliminary results of 222Rn (radon) and 220Rn (thoron) concentrations that were measured in the soils developed on igneous rocks including mafic (pillow lavas, basalts and melaphyre) and acid (keratophyre, rhyolite and rhyolitic tuff) rocks at ten locations in the Kaczawa Mountains (SW Poland). The measurements were carried out at sampling depths of 10, 40 and 80 cm using a RAD7 portable radon system. The highest concentrations of radon (222Rn) were mainly observed in the soils overlaying acid igneous rocks. The highest value of 11 kBq m-3 was obtained at a depth of 10 cm for soils overlaying melaphyre. At depths of 40 and 80 cm, the averages of 222Rn concentrations showed the same values of 3.6 kBq m-3 for all of the soils investigated. The highest concentrations of thoron (220Rn) were observed in soils overlaying acid igneous rocks, i.e. the value of 49 kBq m-3 at a depth of 40 cm for soils overlaying rhyolitic tuff. In the soils developed on basalts, the average concentrations of 222Rn increased with the sampling depth, whereas the average concentrations of thoron (220Rn) depresed with increasing sampling depths, whereas a positive correlation between 232Th activity in the parent rocks and soil gas 220Rn concentrations at all of the sampling depths, whereas a positive correlation between soil gas 222Rn and the 238U activity concentration in the parent rocks as only found at a depth of 40 cm.

Key words: Rn, radon concentrations, thoron concentrations, soil gas, in situ measurements. Sudetes.

Introduction

Radon is an odourless, colourless, inert gas with isotopes of relatively short half-lives, two of which are naturally present in the environment with significance for practical purposes - radon 222Rn (T1/2 = 3.64 d) belongs to the 238U decay series as a product of the α -decay of 226Ra and thoron 220Rn (T1/2 = 55.6 s) belongs to the 232Th decay series as a product of the α -decay of 224Ra (Firestone, 1996). The applicability of both 222Rn (radon) and 220Rn (thoron) has become increasingly recognised as tracers in the field of environmental geosciences (Khattak et al., 2011), among others, in hydrology for investigations of groundwater migration processes and in earthquakes and volcanic activity as a possible precursor of these events (Cox et al., 1980; Gervino et al., 2012; Ramola et al., 1990). Some investigations have been done to measure 222Rn concentrations for soils developed on fault zones and uranium deposits (King, 1978; Solecki 1997; Malczewski and Żaba, 2007).

As a radioactive gas naturally emitted from the ground, radon has recently become an excellent tool in every aspect of geological research. The radon concentration values are correlated with the geological characteristics of the area studied. Radon measurements have usually been carried out in regions where high levels could have been expected (Malczewski and Żaba, 2007).

In the present study, the authors report the first results of 222Rn (radon) and 220Rn (thoron) concentrations measured at various depths in soils, mostly regosols and lithosols, developed on the igneous rocks at ten locations in the area of the Kaczawa Mountains in southwestern Poland (Fig. 1). These measurements presented here were taken in June 2014.

¹ Maria Dziurowicz, Dariusz Malczewski, Jerzy Żaba, The Faculty of Earth Sciences, The University of Silesia, Będzińska 60, 41-200 Sosnowiec, Poland, maria.dziurowicz@us.edu.pl, dariusz.malczewski@us.edu.pl, jerzy.zaba@us.edu.pl

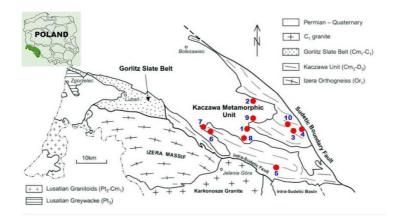


Fig. 1. Schematic map of the Kaczawa Unit in the West Sudetes showing in situ measurement locations 1-10. Age assignments: Pt, Proterozoic; Cm, Cambrian; Or, Ordovician; D, Devonian; C, Carboniferous; 1, early; 3, late. After: Aleksandrowski and Mazur, 2002.

The Kaczawa metamorphic complex (the Lower Unit of the Kaczawa Mountains) is the largest geological unit of the Sudetes and is composed of Paleozoic low-grade metamorphic rocks of sedimentary and volcanic origin. The age of these rocks dates from the Cambrian/Ordovician period through the Lower Carboniferous (Aleksandrowski and Mazur, 2002; Kryza et al., 1990). Tertiary tectonic activity terminated the development of the Miocene-aged basalts.

The main purpose of the study was to show the preliminary results of measurements of 222Rn (radon) and 220Rn (thoron) concentrations in soils developed on igneous rocks in the area of the Kaczawa Mountains as a function of the 238U and 232Th activity concentrations in the parent rocks. The relationships between the radon and thoron concentrations and meteorological factors such as temperature, atmospheric pressure and relative humidity were not performed here because the variability of meteorological parameters is complex and requires more experimental data.

Materials and Methods

In-situ measurements of ²²²Rn and ²²⁰Rn concentrations in the soils in the Kaczawa Mountains were carried out using a RAD7 portable radon system (Durridge Company, Inc.) working in sniff mode. The system contains a solid-state ion-implanted planar silicon detector and a built-in pump with a flow rate of 1 L min⁻¹. Inlet filters with a pore size of 1 μ m block fine dust particles and radon daughters from entering the test chamber. The alpha spectrometry that is used by RAD7 system permits the signals of the ²²²Rn and ²²⁰Rn progeny to be spectrally separated as these have different alpha energies. The detector operates in a wide range of external relative humidity from 0 % to 95 % and internal humidity of 0 % to 10 % with a sensitivity of 4 Bq m⁻³ and an upper linear detection limit of 800 kBq m⁻³ (User Manual: Durridge Company Inc., 2000).



Fig. 2. 16 cm long soil gas probe.

The 16, 46 and 106 cm long soil gas probes that were used for the field work were made of stainless steel (Fig 2). These probes were inserted into the soil at depths of 10, 40 and 80 cm. After inserting the probe at the specified depth, the sampling outlet was connected to the inlet of the RAD7 via a small drying tube, which allowed the air to be removed from the soil and delivered directly to the detector chamber without dilution by

outside air. In our measurements, the cycle time was 15 min and three cycles were performed. A single run at a specified depth was 45 min. The final result was the mean of these three measurement cycles.

The activity concentrations of primordial radionuclides (⁴⁰K, ²³²Th and ²³⁸U) in the igneous parent rocks of the Kaczawa Mountains were determined using an HPGe gamma-ray spectrometry system (Makowska, 2010). The system GX3020 (Canberra Industries) is based on coaxial HPGe Extended Range detector with a relative efficiency of 32 %, energy resolution of 0.86 keV at 122 keV and 1.76 keV at 1332 keV, and detector bias voltage of 4000 V. The rock samples, after crushing and then six-month collection, were measured in Marinelli 450 containers with the total duration of a single measurement of two days. For the efficiency calibration, determination of radionuclides and their activities the LabSOCS (Laboratory Sourceless Calibration Software) and Genie 2000 v.3 software packages were used. The activities of the particular radionuclides were calculated from the following gamma transitions (energy in keV): non series - ⁴⁰K (1460.8), thorium series - ²⁰⁸Tl (510.8, 583.1, 860.6 and 2614.5), ²¹²Pb (238.6 and 300.0), ²²⁸Ac (338.3, 911.6 and 969.1), uranium series - ²¹⁴Pb (241.9, 295.2 and 351.9) and ²¹⁴Bi (609.3, 1120.3 and 1764.5).

Results and Discussion

The soil gas ²²²Rn and ²²⁰Rn concentrations for all ten measurement locations are given in Table 1.

Tab. 1. Soil gas ²²² Rn and	²²⁰ Rn concentrations at specified depths in soils developed on igneous rocks. Uncertainties are quoted as two
	standard deviations of counting.

standard deviations of counting.									
No.	Measurement	Parent rock		Meteorological	Sampling	²²² Rn (radon)	²²⁰ Rn		
				conditions	depth	concentration	(thoron)		
	Locations	T		Temperature (t)	[cm]	[Bq m ⁻³]	concentration		
		Туре	Age	Relative humidity (RH)			[Bq m ⁻³]		
1	Wielislaw Organ			t=24.6°C RH= 23%	10	4262 ± 736	11563 ± 824		
	N51°02.091'	Rhyolite	Permian	t=26.9°C RH=19%	40	6200 ± 1642	$6020\pm\ 697$		
	E015°52.126'			t=24.9°C RH=22%	80	9898 ± 2031	5593 ± 565		
	h = 202 m								
2	Wilcza Mountain			$t=32.4^{\circ}C$ RH= 7%	10	517 ± 100	6916 ± 1018		
	N51°06.328'	Basalt	Miocen	t=28.6°C RH=23%	40	1198 ± 129	2303 ± 292		
	E015°54.712' h = 262 m			t=33.6°C RH=24%	80	1262 ± 147	1219 ± 124		
3	Myślibórz Gorge			$t=22.1^{\circ}C$ RH= 14%	10	327 ± 48	660 ± 214		
	N51°00.904'	Pillow lava	Cambrian	$t=24.6^{\circ}C$ RH=30%	40	430 ± 130	532 ± 176		
	E016°05.997'			t=23.4°C RH=31%	80	832 ± 120	473 ± 144		
	h = 303 m			t=21.2°C RH= 21%	10	1572 ± 158	2626 ± 270		
	Myślibórz Small Organ			t=21.2°C RH= 21% t=22.2°C RH=24%	10 40	1572 ± 158 4873 ± 1204	2626 ± 270 1431 ± 172		
4	N51°01.304'	Basalt	Miocen	t=22.2 C RH=24% $t=21.4^{\circ}$ C RH=25%	40 80	4873 ± 1204 5297 ± 1281	1431 ± 172 1262 ± 214		
-	E016°07.718'	Dasan	MIOCEII	1–21.4 C KH–2370	80	5297 ± 1261	1202 ± 214		
	h = 347 m								
	Mysłów			t=26.6°C RH= 5 %	10	2658 ± 330	26866 ± 1256		
-	N50°54.920'	¥7 . 1	0.1	$t=25.0^{\circ}C$ RH= 4%	40	6245 ± 440	20051 ± 923		
5	E015°58.443'	Keratophyre	Ordovician	t=29.0°C RH=22%	80	1861 ± 409	3928 ± 395		
	h = 493 m								
	Wleński Gródek			t=12.4°C RH= 35%	10	$1435\pm~303$	1532 ± 360		
6	N51°01.051'	Pillow lava	Cambrian	t=11.4°C RH=37%	40	3354 ± 353	802 ± 162		
Ū	E015°39.752'	I IIIOw lava	Cambrian	t=10.6°C RH=24%	80	6085 ± 1017	3756 ± 320		
	h = 342 m				1.0				
	Wleński Gródek			$t=11.7^{\circ}C$ RH= 22%	10	903 ± 236	9433 ± 698		
7	N51°00.771'	Basalt	Miocen	t=19.4 [°] C RH= 4% t=19.5 [°] C RH=29%	40 80	258 ± 96	3427 ± 350		
	$E015^{\circ}39.397'$ h = 397 m			t=19.5°C KH=29%	80	7136 ± 626	2908 ± 172		
	Lubiechowa			t=17.3°C RH=4 %	10	11324 ± 1382	10068 ± 1128		
8	N50°59.842'			t=17.3 C RH= 4 % $t=20.5^{\circ}$ C RH=26%	40	11324 ± 1382 4489 ± 564	10008 ± 1128 2554 ± 502		
	E015°50.375'	Melaphyre	Permian	$t=20.3$ C RH=20% $t=18.2^{\circ}$ C RH=27%	40 80	1121 ± 484	1033 ± 144		
	h = 365 m			1 10.2 C Idi-2770	00	1121 - 104	1000 - 114		
9	Dynowice			t=25.2°C RH= 8%	10	1000 ± 255	17922 ± 1430		
	N51°03.427'	Rhyolitic tuff	Permian	$t=27.3^{\circ}C$ RH=26%	40	2305 ± 194	48842 ± 4074		
	E015°51.675'			t=26.1°C RH=26%	80	1233 ± 207	12091 ± 629		
	h = 181 m								
	Czartowska Rock			t=18.3°C RH= 8%	10	1161 ± 270	2656 ± 234		
10	N 51°02.15'	Basalt	Miocen	t=21.6°C RH=25%	40	6505 ± 953	3561 ± 578		
10	E016°01.687'	Dasan	WHOCEH	t=18.8°C RH=26%	80	$860\pm~277$	1329 ± 225		
	h = 442 m								

At 10 cm

Soil gas ²²²**Rn concentrations at a depth of 10 cm** (Tab. 1) varied from 327 Bq m⁻³ at point 3 (pillow lava, Myślibórz Gorge) to 11.3 kBq m⁻³ at point 8 (melaphyre, Lubiechowa) with an arithmetic mean of ca 2500 Bq m⁻³. It is interesting to note that for soil developed on melaphyre, which is a volcanic rock similar to basalt in origin and appearance (palaeozoic basalt), the value of the ²²²Rn concentration was exceptionally high in comparison with the other locations at the same depth. The arithmetic mean without the value for melaphyre equalled 1550 Bq m⁻³, i.e. nearly two times less. However, in order for the authors to come to the appropriate conclusion, additional measurements at this location are required.

The soil gas ²²⁰Rn concentrations at a depth of 10 cm (Tab. 1) varied from 660 Bq m⁻³ (Myśliborz Gorge, pillow lava) to 27 kBq m⁻³ (Mysłów, keratophyre) with an arithmetic mean of 9024 Bq m⁻³.

At 40 cm

Soil gas ²²²**Rn concentrations at a depth of 40 cm** (Tab. 1) varied from 258 Bq m⁻³ at point 7 (basalt, Wleński Gródek) to 6506 Bq m⁻³ at point 10 (basalt, Czartowska Rock) with an arithmetic mean of ca 3600 Bq m⁻³. The highest concentrations (> 6000 Bq m⁻³) were recorded at three locations, i.e. at points 1 (rhyolite, Wielisław Organ), at point 5 (keratophyre, Mysłów) and at point 10 (basalt, Czartowska Rock). Exceptionally low ²²²Rn concentrations (< 500 Bq m⁻³) were noted at points 3 (pillow lava, Myślibórz Gorge) and 7 (basalt, Wleński Gródek). The concentrations of ²²²Rn measured at a depth of 50 cm in soil gas developed on granitic rocks between 133 Bq m⁻³ and 143 kBq m⁻³ were reported in Northern Malaysia (Almayahi et al., 2013).

Soil gas ²²⁰**Rn concentrations at 40 cm** (Tab. 1) varied from 532 Bq m⁻³ (Myśliborz Gorge, pillow lava) to 49 kBq m⁻³ (Dynowice, rhyolitic tuff) with an arithmetic mean of 8952 Bq m⁻³. The concentrations of ²²⁰Rn at a depth of 50 cm that ranged from 35 to 403 Bq m⁻³ were observed in Malaysia (Almayahi et al., 2013).

At 80 cm

At a depth of 80 cm (Tab. 1), the highest soil gas ²²²Rn concentration of 9899 Bq m⁻³ was found at location 1 (rhyolite, Wielisław Organ), and the lowest value of 833 Bq m⁻³ was measured at location 3 (pillow lava, Myślibórz Gorge) with an arithmetic mean of 3600 Bq m⁻³, which is significantly lower than an average (32 kBq m⁻³) reported for ²²²Rn in a study of soils developed on metamorphic and sedimentary rocks at 80 cm in the Kaczawa Mountains (Wołkowicz, 2007). In the Kaczawa Mountains the average concentrations of ²²²Rn at 10, 40 and 80 cm are definitely lower than those observed in similar soils in the neighbouring Karkonosze-Izera Block, i.e. 8, 78 and 224 kBq m⁻³, respectively (Malczewski and Żaba, 2007). An average concentration of ²²²Rn in soil gas developed on weathered granite of 100 kBq m⁻³ was reported in Guangdong Province, China (Wang et al., 2012).

The soil gas ²²⁰**Rn concentrations at a depth of 80 cm** (Tab. 1) ranged from 473 Bq m⁻³ (Myśliborz Gorge, pillow lava) to 12 kBq m⁻³ (Dynowice, rhyolitic tuff), with an arithmetic mean of 3359 Bq m⁻³. In the Kaczawa Mountains region the average concentrations of ²²⁰Rn at 40 and 80 cm are lower than those observed in similar soils in the neighbouring Karkonosze-Izera Block, i.e., 12.7 and 16.3 kBq m⁻³, respectively (Malczewski and Żaba, 2007). At 10 cm these concentrations were comparable - 9024 and 5450 Bq m⁻³, respectively. A significantly higher average concentration of ²²⁰Rn of 294 kBq m⁻³ at a depth of 80 cm was recorded in Guangdong Province, China (Wang et al., 2012). However, the authors did not explain the origin of such high concentrations of ²²⁰Rn in the investigated soil gas.

Concentrations of ²²²Rn in soils developed on basalts

In the Kaczawa Mountains measurements of ²²²Rn concentrations in the soils developed on basalts were taken at four locations: 2 (Wilcza Mountain), 4 (Myślibórz Small Organ), 7 (Wleński Gródek) and 10 (Czartowska Rock). The data that were collected permitted the authors to draw preliminary conclusions regarding these soils at the specified depths. As can be seen in Fig. 3, the soil gas ²²²Rn concentrations increase with increasing sampling depth with the average values of 1000, 3200 and 3600 Bq m⁻³ for depths of 10, 40 and 80 cm, respectively.

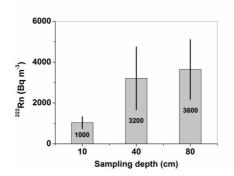


Fig. 3. Average soil gas 222Rn concentrations at points located on soils developed on basalts vs. sampling depth.

Concentrations of ²²⁰Rn in soils developed on basalts

Measurement points located on soils developed on basalts were characterised by higher ²²⁰Rn concentrations at 10 cm than at 40 and 80 cm. Fig. 4 shows a decrease in the average soil gas ²²⁰Rn concentrations with increasing sampling depth. A similar effect of ²²⁰Rn concentrations at points located on the slopes were observed in the Karkonosze-Izera Block (Malczewski and Żaba, 2007). More experimental data are needed to explore this effect.

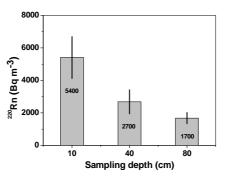


Fig. 4. Average soil gas²²⁰Rn concentrations at points located on soils developed on basalts vs. sampling depth.

Comparing Fig. 3 and 4, it is visible that the soil gas ²²²Rn concentrations increased with increasing sampling depth, whereas the soil gas ²²⁰Rn concentrations decreased with increasing sampling depth in soils developed on basalts. There are a few possible ways to interpret the different relationships for thoron and radon. Most of the thoron decay processes occur in soil with a relatively high concentration of thorium and therefore the ²²⁰Rn concentration is expected to be high. The ²²⁰Rn exhalation tends to decrease with an increase in depth, particularly when measured near the surface of basalts, which is why lower ²²⁰Rn concentration values were measured at 80 cm (Fig. 4). Unlike ²²⁰Rn, ²²²Rn has a long half-life and it can accumulate in significantly higher concentrations; so, slight variations were observed in the ²²²Rn concentrations at depths of 40 and 80 cm (Fig. 3).

²²²Rn and ²³⁸U correlations

As can be seen in Fig. 5a, the soil gas 222 Rn concentrations at a depth of 10 cm and parent rock 238 U activities were uncorrelated (r = - 0.02). When excluding point 8 (melaphyre), the correlation coefficient becomes significantly positive, r = 0.40 (Fig. 5b).

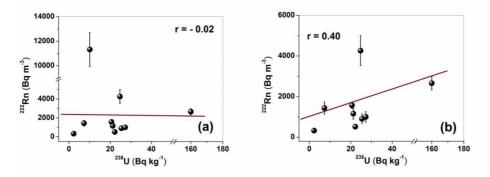


Fig. 5. Soil gas 222 Rn concentration at a depth of 10 cm vs. 238 U activity: (a) for all of the measurement locations and (b) without point 8 (melaphyre). The solid lines represent linear fits, r - correlation coefficient.

At a depth of 40 cm, for all of the measurement locations, the correlation between 222 Rn concentrations and 238 U activity in the parent rocks was 0.41 (Fig. 6).

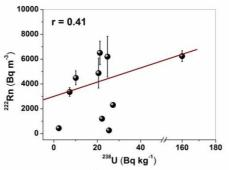


Fig. 6. Soil gas ²²²Rn concentration at a depth of 40 cm vs. ²³⁸U activity. The solid line represents a linear fit, r – correlation coefficient.

At a depth of 80 cm, the correlation 222 Rn – 238 U was weak and negative, r = -0.13 (Fig. 7).

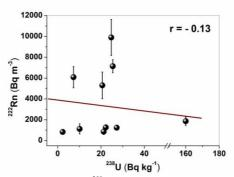


Fig. 7. Soil gas ²²²Rn concentration at a depth of 80 cm vs. ²³⁸U activity. The solid line represents a linear fit, r – correlation coefficient.

²²⁰Rn and ²³²Th correlations

As can be seen in Fig. 8, a strong correlation was observed (r = 0.93) between the ²³²Th activity in the parent rocks and ²²⁰Rn soil gas concentrations at a depth of 10 cm.

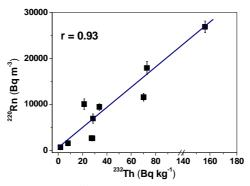


Fig. 8. Soil gas ²²⁰Rn concentration at 10 cm vs. ²³²Th activity. The solid line represents a linear fit, r – correlation coefficient.

At a depth of 40 cm, for all of the measurement locations, the correlation coefficient was 0.56 (Fig. 9a). When point 9 (rhyolitic tuff) was excluded the correlation coefficient increases to 0.96 (Fig. 9b).

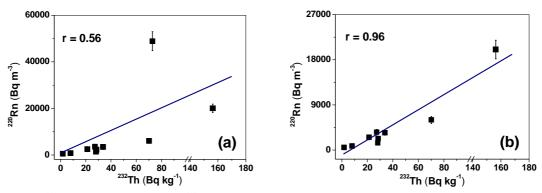


Fig. 9. Soil gas ²²⁰Rn concentration at 40 cm vs. ²³²Th activity for all of the measurement locations (**a**) and (**b**) without point 9 (rhyolitic tuff). The solid lines represent linear fits, r – correlation coefficient.

At 80 cm the correlation between the ²³²Th activity in the parent rocks and soil gas ²²⁰Rn concentrations was lower than for those at 10 and 40 cm but it was still significant (r = 0.45, Fig. 10). Without the rhyolitic tuff, the correlation was slightly higher (r = 0.56).

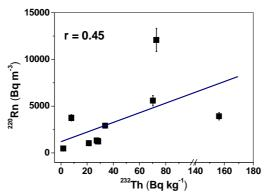


Fig. 10. Soil gas ²²⁰Rn concentration at 80 cm vs. ²³²Th activity. The solid line represents a linear fit, r – correlation coefficient.

²²⁰Rn and ²²²Rn correlations

The average concentrations of ²²⁰Rn and ²²²Rn for all of the profiles were essentially uncorrelated (r = -0.07, Fig. 11a). However, excluding the concentrations in soils developed on keratophyre and rhyolitic tuff, the correlation coefficient was 0,68 (Fig. 11b). This probably results from the predominance of ²²⁰Rn over ²²²Rn at locations 5 and 9 as an effect of the high activity concentrations of ²³²Th in the parent rocks.

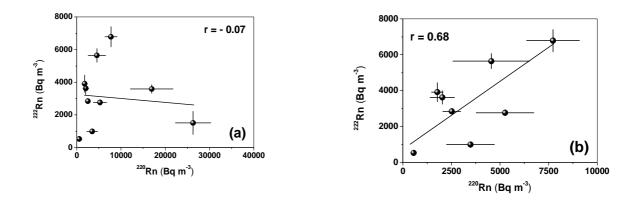


Fig. 11. Correlation of 220 Rn and 222 Rn concentrations averaged for all of the depths (**a**) and (**b**) without points 5 (keratophyre) and 9 (rhyolitic tuff). The solid lines represent linear fits, r – correlation coefficient.

Conclusions

Our preliminary study showed that a positive correlation was found between soil gas 222Rn concentrations and the 238U activity concentration in the parent rocks at a depth of 40 cm, whereas at sampling depths of 10 and 80 cm, these concentrations were uncorrelated. More experimental data are needed to explain this effect. Positive correlations between 232Th activity in the parent rocks and soil gas 220Rn concentrations were found at all of the sampling depths of 10, 40 and 80 cm. The average concentrations of 220Rn and 222Rn were correlated excluding the points that were located on soils that had developed on keratophyre and rhyolitic tuffs.

Measurements of the 238U and 232Th activity concentrations in soils compared to the 222Rn and 220Rn concentrations developed on the rocks of the Kaczawa Mountains are planned as the work presented here is still in progress.

References

- Aleksandrowski P., Mazur S.: Collage tectonics in the northeasternmost part of the Variscan Belt: the Sudetes, Bohemian Massif. In: Palaeozoic Amalgamation of Central Europe. Winchester J.A., Pharaon T.C. & Verniers J. (eds.), *Geological Society, London, Special Publications 201:237-277, 2002.*
- Almayahi B.A., Tajuddin A.A., Jaafar M.S.: In situ soil Rn-222 and Rn-220 and their relationship with meteorological parameters in tropical Northern Peninsular Malaysia. *Radiation Physics and Chemistry 90:* 11-20, 2013.
- Cox M.E., Cuff K.E., Thomas D.M.: Variation of ground radon concentrations with activity of Kilauea volcano, Hawai. *Nature* 288:74-76. 1980.
- Firestone, R. B. (eds): Table of isotopes. Wiley-Interscience, Lawrence Berkeley National Laboratory, 1996.
- Gervino G., Lavagno A., Laiolo M., Cigolini C., Coppola D., Periale L.: Monitoring radon emission anomalies at Stromboli Island as a tracer of eruptive events and "near field" earthquakes. *Eur. Phys. J C* 24. 2012.
- Khattak N.U., Khan M.A., Ali N., Abbas S.M.: Radon monitoring for geological exploration: A review. *Journal* of Himalayan Earth Sciences 44(2): 91-102, 2011.
- King C.Y.: Radon emanation on San Andreas Fault. Nature 271: 516-519, 1978.
- Kryza R., Muszynski A., Vielzeuf D.: Glaucophane-bearing assemblage overprinted by greenschist-facies metamorphism in the Variscan Kaczawa complex, Sudetes, Poland. *Journal of Metamorphic Geology* 8:345-355, 1990.
- Makowska M.: Natural radioactivity of select rocks in the Kaczawa Mountains (Sudetes, Poland) M.S. Thesis submitted to the Faculty of Earth Sciences, the University of Silesia, Katowice, *Poland. pp. 107. 2010*
- Malczewski D., Żaba J.: ²²²Rn and ²²⁰Rn concentrations in soil gas of Karkonosze-Izera Block (Sudetes, Poland). J. Environ. Radioactivity 92: 144-164, 2007.
- Ramola R.C., Singh A., Sandhu A.,S., Virk H.S.: The use of radon as an Earthquake precursor. *Nucl. Geophys.* 4(2): 275-287, 1990.
- Solecki A.T.: Radon geochemistry. In: XVII Szkoła Jesienna Polskiego Towarzystwa Badań Radiacyjnych im. Marii Skłodowskiej Curie. Zakopane (Poland), 22-26 September, 124-154.
- User Manual: Durridge Company Inc, RAD7 Radon Detector. Part No. 1280. Durridge Company Inc., Bedford, MA, 2000.
- Wang N., Peng A., Xiao L., Chu X., Yin Y., Qin C., Zheng L.: The level and distribution of Rn-220 concentration in soil-gas in Guangdong Province, China. *Radiation Protection Dosimetry* 153(SI 1-3):204-209, 2012.
- Wołkowicz S.(ed.): Radon potential of Sudetes and selected units of Fore-Sudetic Block. In: Radon Potential of Sudetes with Determination of Potentially Medicinal Radon Water Areas Państwowy Instytut Geologiczny. Warszawa, 2007.